

# XIII INTERNATIONAL WINTER ROAD CONGRESS

QUÉBEC, FEBRUARY 8 TO 11, 2010



Québec 🚟

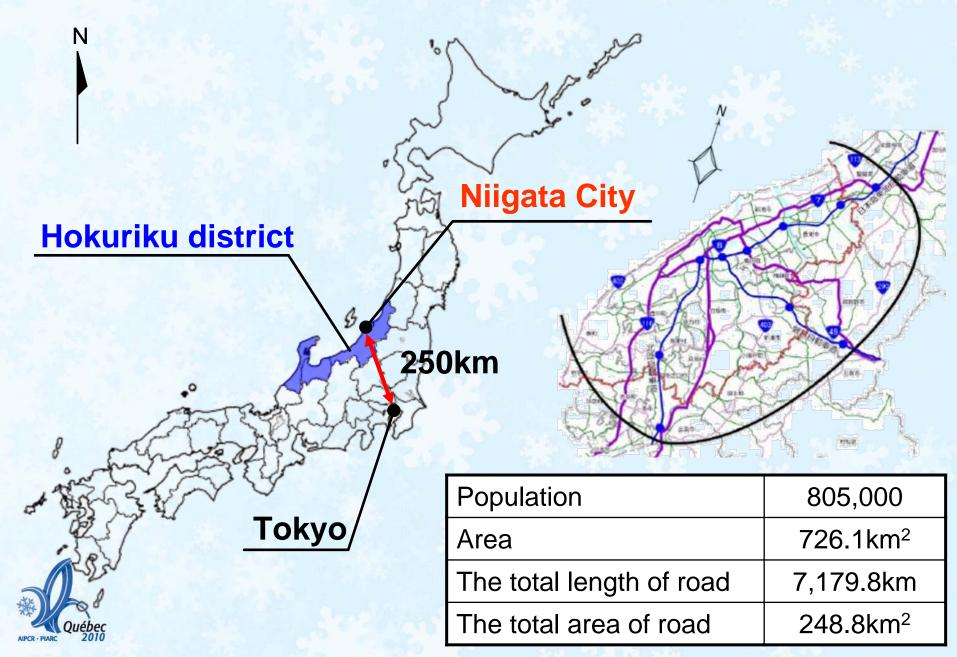
## SUSTAINABLE WINTER SERVICE FOR ROAD USERS COOPERATIVE INITIATIVES TO PROTECT WINTER ROAD TRANSPORTATION IN NIIGATA CITY Naoki IMAMORI Niigata National Highway Office of the Hokuriku Regional Development Bureau, Ministry of Land, Infrastructure, Transport and Tourism, Japan **Tecnical Official** imamori-n84bq@hrr.mlit.go.jp

#### Location of Hokuriku district and Niigata city





#### Range of introduction of this approach



#### Culture and geography of Niigata



#### Purpose of this presentation

The road management for avoiding traffic congestion by Information Shearing and Information Provision when unusual heavy snowfall happen in Niigata City



## Reason of traffic confusion (by view of information confusion)

#### Incompleteness of information shearing

Road managers may not grip information of traffic accident or road closures outside their jurisdiction.



#### Incompleteness of information provision

If road managers can't provide information of traffic accident, traffic jam or detour for road users, the traffic may concentrate specific route like the national highway.



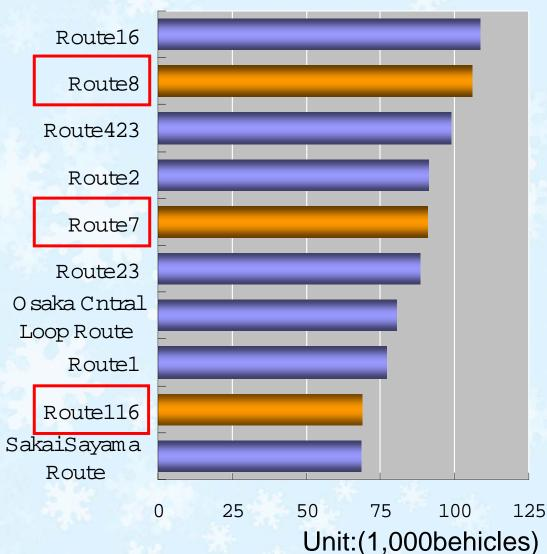
#### Road Categories and Managers in Niigata City

Road category	Road manager
National Expressway	East Nippon Expressway Co., Ltd.
National highway (managed by national government)	Niigata National Highway Office of the Hokuriku Regional Development Bureau, Ministry of Land, Infrastructure, Transport and Tourism
National highway (managed by prefectural government)	Niigata City
Major regional roads	Niigata City



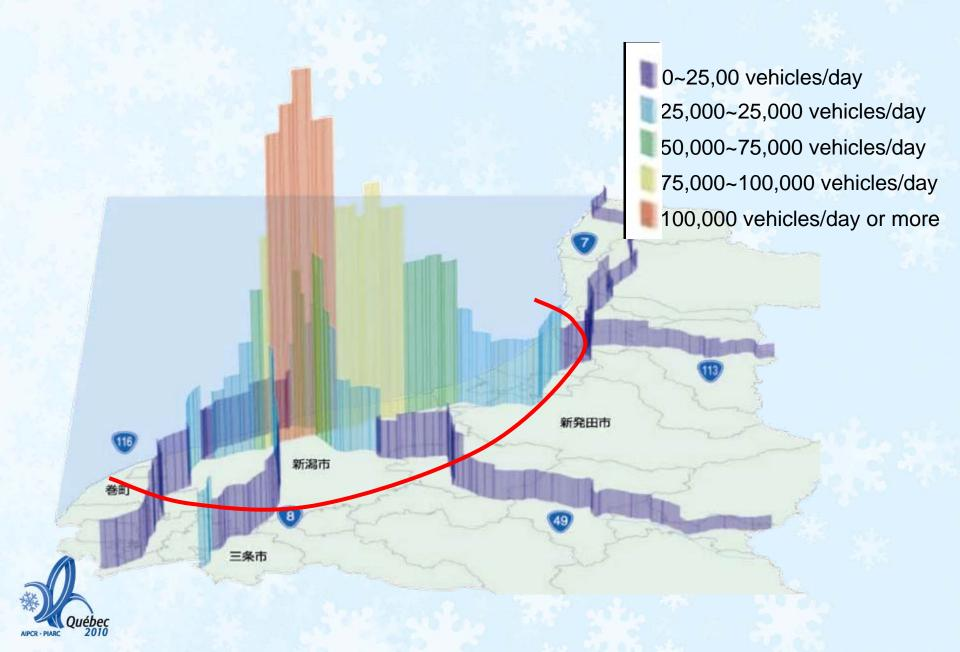
#### 105,000vehicles/12h








Reference: 2005 Road Transport Census, traffic density in 12 hours (local road)

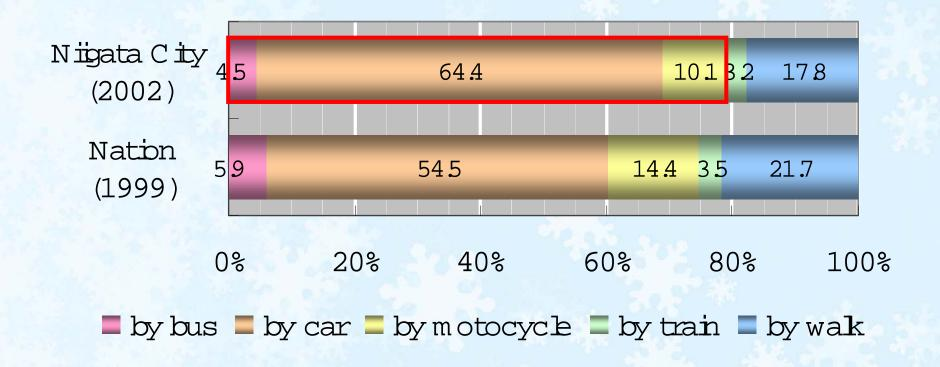






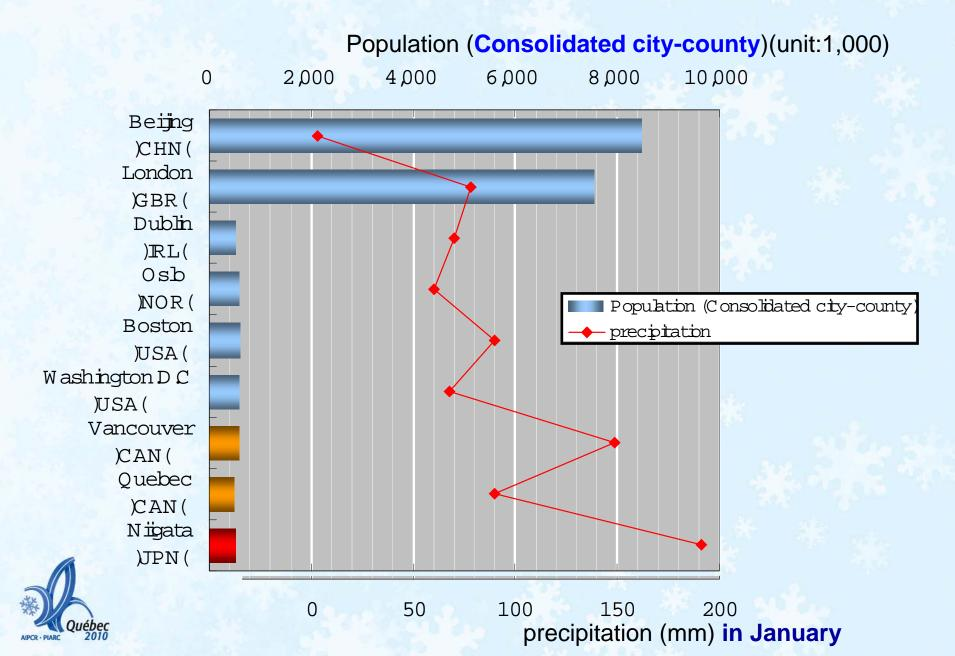








#### Climate of Niigata City in winter



#### Method of this approach



#### Information Exchange Headquarters

step1  $\cdot$  – – – – step2  $\cdot$  – – – – step3

**National expressway** 

Information

**National highway** 

Information

**Main district way** 

Information

**Traffic accidents** 

Information

Information Exchange Headquarters



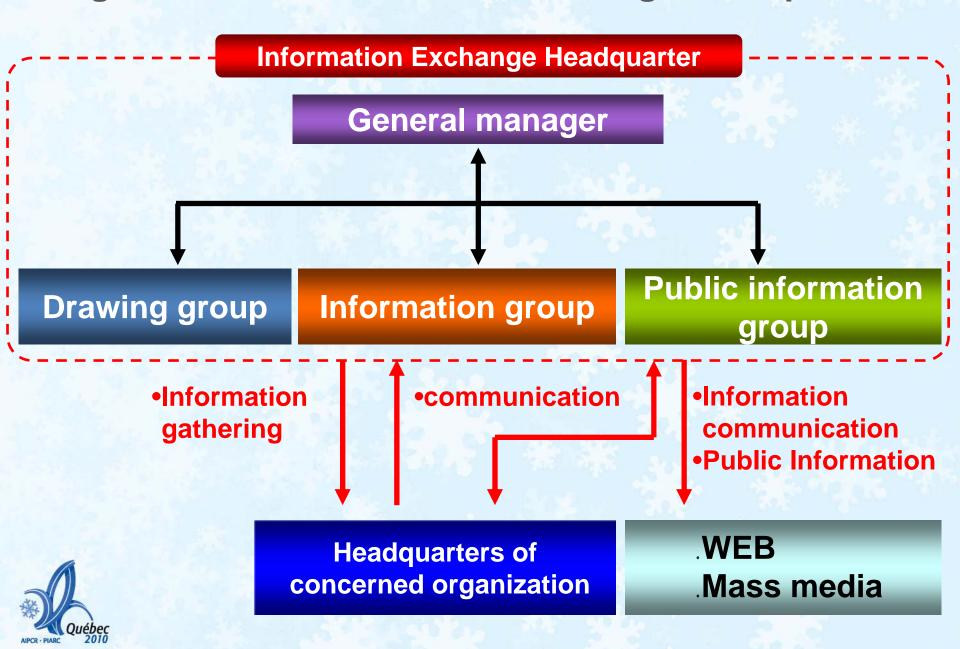
- •Road User
- Residents
- Communication

Unitary Information





#### Organization of Information Exchange Headquarters



#### **Joint Training**

#### **Information gathering**



### Conference for information provision



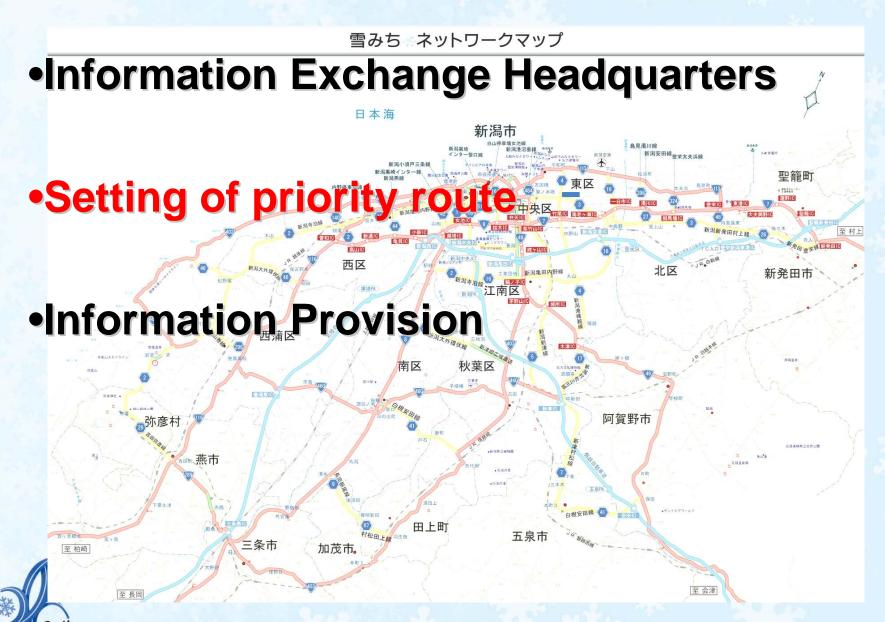
## Arrangement and shearing of information



#### **Preparation for press release**



#### Method of this approach



#### "Yuki Michi" Network



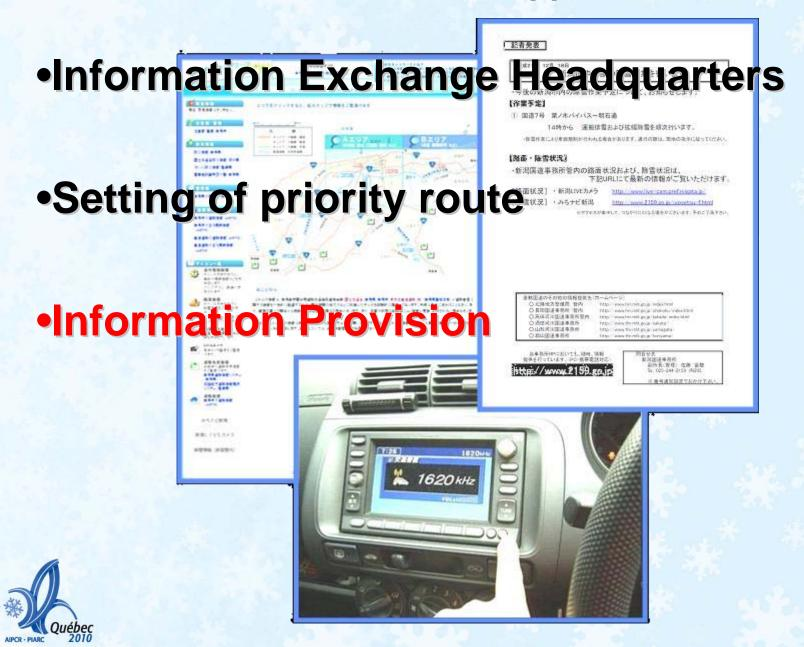
#### View of setting the network

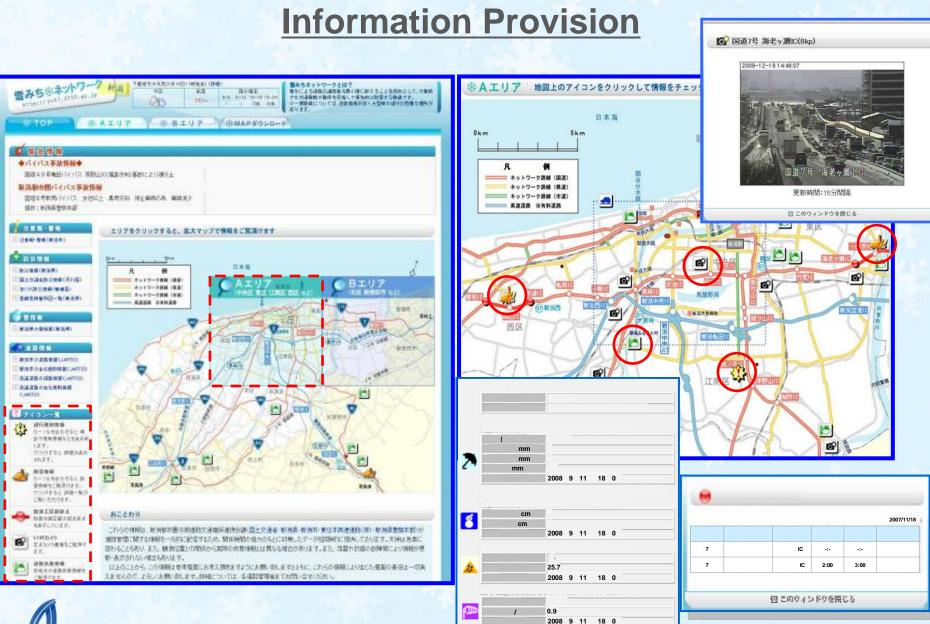
- 1.Ntional highway: managed by national government and National Expressway
- 2.Route: parallel to National highway or National Expressway
- 3. Route: connected National highway to route like "3."
- 4.Access route of interchange for national expressway or national highway
- 5.Access route with medical facilities
- 6.Route: all type vehicles can pass





#### Method of this approach







#### **Problems and Future Purpose**

#### **Information Exchange Headquarters**

- It is necessary that the system development that can be displayed by inputting consolidated information on the map.
- It is necessary to prepare a brief manual.



#### **Problems and Future Purpose**

#### Information provision

- Improving a Web site to expand added imformation
- Make a publication of "Yuki-Michi network"
- Examination of present information provision





#### **Future purpose**

- Information shearing and provision
- Cooperative initiative to protect winter road transportation



- Not Information shearing and provision but coordination with snow removal
- Applying other road disaster



Thank you very much for your attention.

